## SILVER LAKE IMPROVEMENT ASSOCIATION

2020 Annual Membership Meeting

## Welcome & Introductions

#### **2019 Board Members**

- President: Rick Gelbmann
- Vice Pres: Paul Nichol
- Secretary: Kristen Rieser
- Treasurer: Joyce Germscheid
- Member: Missy Lillie
- Member: John Muller
- Member: Cheryl Ettlinger

#### 2019 Liaisons

- North St. Paul: Joyce G/Rick G
- Maplewood: Paul Nichol
  - VBWD: John Muller
  - MN DNR: Joyce Germscheid
  - Ramsey Co: Rick Gelbmann
  - Treatment: Joyce Germscheid
- Newsletter: Missy Lillie
- Cleanup/Splash: Sherry&Mark Long
- Website: Jason Lehmer
- Water Data: Mark Kotz



- Welcome and Introduction
- Approve Agenda
- Election of Board Members
- Financial and Membership Report
- Review of Water Level Presentation
- 2019 Activities
- 2020 Goals
- 2020 Treatment Plans
- Open Forum
- Adjourn

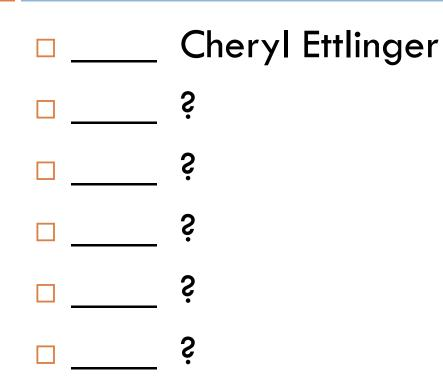
## **Election of Board Members**

How do elections work? - Bylaws

- President: Rick Gelbmann (ends 2022)
- Secretary: Kristen Rieser (ends 2022)
- Treasurer: Joyce Germscheid (ends 2022)
- Member: Cheryl Ettlinger (ends 2020)
- □ Member: Open (ends 2020)
- □ Member:
- □ Member:

- John Muller (ends 2021)
- Paul Nichol (ends 2021)

## Ballot



#### \*Vote for 2 Positions

## 2019 Financial Statement

Description	2018	2019
Starting Balance	1,440	3227.06
Member Contributions	1,425	1629.15
Fundraising	1,027	664.82
DNR Treatment Grants	0	0
<b>Treatment Contractor Fee</b>	(250)	(1395)
Expenses: 501(c)(3), Misc	(414)	(164)
Ending Balance	\$3,228	\$4,802

## 2019 Membership

## 27 out of 36 Lakeshore owners are members

13 Non-lakeshore members

40 Total members in 2019

## 2019 Membership

Please Join or Renew!

- Online Payments Accepted!
- \$25 Annual Dues
- Donations are also accepted
- We are now a 501c3 non-profit
  - Tax documentation forms for 2019.
- Newsletter emailed to members late February

### Presentation

## Summary of: Silver Lake Water Level Presentation

Made by: Valley Branch Watershed District

Oct 22, 2019.

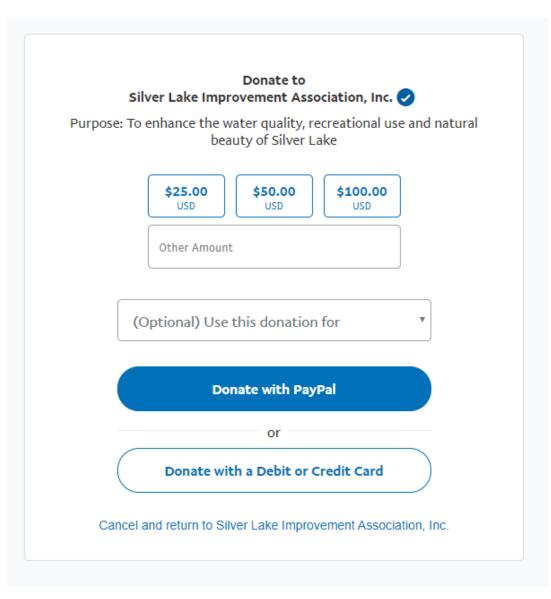


Fundraising & Outreach

North St Paul Historic Society

Presentation

- Neighborhood Watch donations \$56
- Wine Tasting in October (Cold!!) \$608
- Online membership & donations



### Funding Partnerships

- North St Paul Half the cost of treatment (\$1,395)
- Maplewood \$440 (2019)\*
- Oakdale \$400 (2018)\*

### Technical Partnership Outreach -1

- Valley Branch Watershed District
  - \$1,500 for AIS boat inspections
  - Spent Lime Filtering System
- City of North St Paul
  - Road & Storm Sewer Improvements
- City of Maplewood
  - Lake Access maintenance

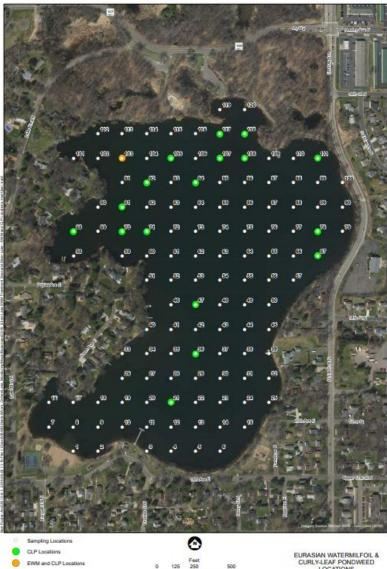
Technical Partnership Outreach - 2
Ramsey/Washington County AIS
Additional AIS boat inspections
Washington Co.
Lake Assoc. Meeting

## 2019 Activities – Lake Treatment

## Goal: Increase native plants & reduce invasive species

- Two plant surveys completed VBWD/Ramsey Co and DNR
  - Minimal invasive plants found early
  - Second survey showed invasives
- Off-shore treatment completed June and July
- On-shore treatment for lakeshore for participating homeowners June & July
- Encourage Sediment & Phosphorous Projects

## Point Intercept Survey



Prepared by Margaret Rabel and Kelly Wild, Barr Engineering Co., for Valley Branch Watershed District based on results of a plant survey completed by Ramsey County SWCD on April 29, 2019. The Valley Branch Watershed District prepared this map to assist the Sherr Lake Improvement Association. EURASIAN WATERMILFOIL & CURLY-LEAF PONDWEED LOCATIONS Silver Lake (62000100) Ramsey County Valley Branch Watershed District

## Meandering Survey

0 - Not Found

2 - Common

1 - Sparse/Scattered

0

0

0

Zoomed to Lake Boundary Volume Source: N/A Curly-leaf pondweed **Boat Tracks** 

Boat Tracks

Silver 62000100 Curly-leaf pondweed Survey 05/07/2019



## 2019 Activities – Lake Levels

# Goal: Address long-term lake level issues

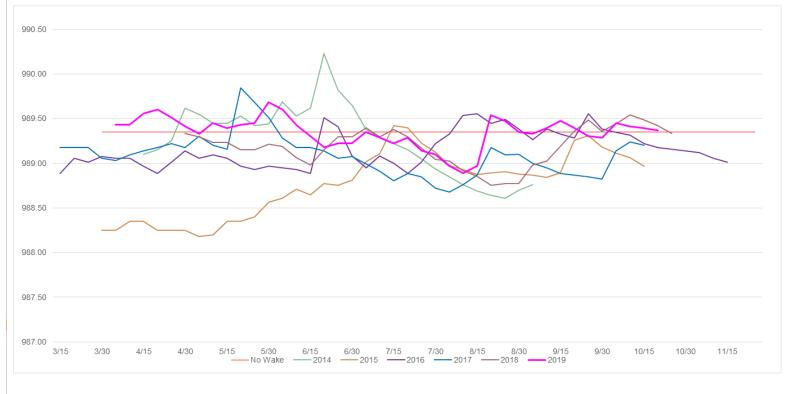
- Very Wet Year
- VBWD owns weir starting Jan. 2020
- Continue voluntary no wake when water above 989.35 ft.

Purchased new sign

- VBWD conducted water level study
- Meeting with VBWD regarding water levels and weir

## 2019 Water Levels

#### **Silver Lake Water Level**





## 2020 Goals – Partnerships

- Continue to develop city partnerships for lake treatment and technical support
  - Meet with cities
- Work with VBWD on Water Issues strategy
- Apply for DNR AIS Grant January
- Explore lake association partnerships
- Possible Business Membership

## 2020 Goals – Lake Management

- Improve the health of the lake
  - Increase native plants & decrease invasive plants
  - Improve water quality (more clarity, less nutrients)
- Treatment
  - Off-shore treatment as needed
  - Perennial problem areas
  - Dependent on funding
- Lake Levels
  - Monitor lake levels
  - Work with governing agencies



## Permitting Process

- Paperwork submittal in winter
- Sample & map invasives after ice-out
- Submit a proposal with maps to DNR
- Limited to 2.6 acres total
- DNR confirms via onsite inspection
- Contractor treats lake
- □ Timing (water temp) is critical for effectiveness

## **2020** Homeowner Actions

Complete individual permit by June

If you treated in 2019
Tell Joyce your plans for 2020

If you did <u>not</u> treat in 2019
Ask Joyce for a permit application

## **2020 Homeowner Actions**

## Watch for and stop invasive species especially: Starry Stonewort and Zebra Mussels







- QuestionsComments
- Adjourn